

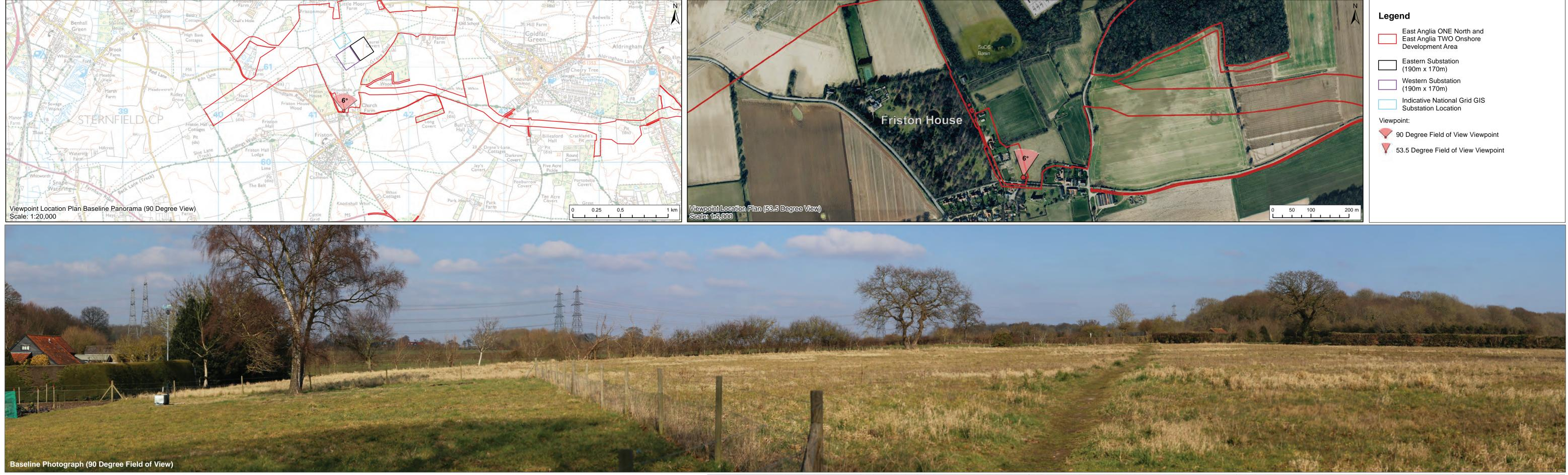
# East Anglia TWO Offshore Windfarm

### National Grid GIS Substation Photomontages: Figure 29.14 Update Viewpoint 2 Friston, Church Road

Applicant: East Anglia TWO Limited Document Reference: ExA.AS-28.D8.V1\_02 SPR Reference: EA2-DWF-ENV-REP-IBR-001095\_02

Date: 25<sup>th</sup> March 2021 Revision: Version 1 Author: ScottishPower Renewables

> Applicable to East Anglia TWO





Rev	Date	Ву	Comment	Approved:		Please consult with the SPR Onshore GIS team to ensure the content is still current before using the information contained on thit may be fulled steam to permitted by law, accept no responsibility or lability (whether in contract, to infoluding negligence) or otherwise in r prors or omissions in the information contained in the map and shall not be liable for any loss, damage or expense caused by such errors or the state of the information contained in the map and shall not be liable for any loss, damage or expense caused by such errors or the state of the information contained in the map and shall not be liable for any loss, damage or expense caused by such errors or the state of the information contained in the map and shall not be liable for any loss.			
1	25/03/2021	LA	First Issue (OPEN)	Checked:	SM	This map has been produced to the late	ase rights 2020. Ordnance Survey 0100031673. atest known information at the time of issue, and has been produced for your information only.		
				Prepared:	LA	Scale @ A3			

Legend							
East Anglia ONE North and East Anglia TWO Onshore Development Area							
Eastern Substation (190m x 170m)							
Western Substation (190m x 170m)							
Indicative National Grid GIS Substation Location							
Viewpoint:							
90 Degree Field of View Viewpoint							
53.5 Degree Field of View Viewpoint							

	East Anglia TWO	(Figure 29.14 - GIS Update)			
		Rev	1	Coordinate	
	Viewpoint 2: Friston, Church Road	Date	25/03/21	System: BNG Datum: OSGB36	
ny 3.		Figure	29.14a		

P:\2015\150887\_EA1N&2\GIS\ArcGIS\ArcMap\ONSHORE\EXAMINATION\210226\_EX\_D8\_VP\_Plans\150887\_EA2\_EX\_LVIA\_VP\_DDP.mxd



# OS reference:641Eye level:14 rDirection of view:6°

641316 E 260542 N 14 m AOD

Horizontal field of view:53.5° (planar projection)Principal viewing distance:812.5 mmPaper size:841 x 297 mm (half A1)Correct printed image size:820 x 260 mm

Camera: Lens: Camera height: Date and time: Canon EOS 5D Mark II 50mm (Canon EF 50mm f/1.4) 1.5 m AGL 22/02/2020, 11:57:16

Contains Ordnance Survey digital data © Crown copyright, All rights reserved 2020 Licence number 0100031673

### Figure: 29.14a Viewpoint 2: Friston, Church Road



Visual representation of 1st year of operational phase Photomontage of the proposed eastern substation and National Grid GIS substation

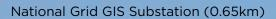
OS reference: Eye level: Direction of view: 641316 E 260542 N 14 m AOD 6°

Horizontal field of view:53.5° (planaPrincipal viewing distance:812.5 mm Paper size: Correct printed image size: 820 x 260 mm

53.5° (planar projection) 841 x 297 mm (half A1)

Camera: Lens: Camera height: Date and time:

Canon EOS 5D Mark II 50mm (Canon EF 50mm f/1.4) 1.5 m AGL 22/02/2020, 11:57:16



Eastern Substation (0.55km)



Contains Ordnance Survey digital data © Crown copyright, All rights reserved 2020 Licence number 0100031673

#### Figure: 29.14b Viewpoint 2: Friston, Church Road



Visual representation of 15th year of operational phase Photomontage of the proposed eastern substation and National Grid GIS substation

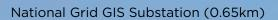
OS reference: Eye level: Direction of view: 641316 E 260542 N 14 m AOD 6°

Horizontal field of view:53.5° (planaPrincipal viewing distance:812.5 mm Paper size:841 x 297 mm (half A1)Correct printed image size:820 x 260 mm

53.5° (planar projection)

Camera: Lens: Camera height: Date and time:

Canon EOS 5D Mark II 50mm (Canon EF 50mm f/1.4) 1.5 m AGL 22/02/2020, 11:57:16



Eastern Substation (0.55km)



Contains Ordnance Survey digital data © Crown copyright, All rights reserved 2020 Licence number 0100031673

#### Figure: 29.14c Viewpoint 2: Friston, Church Road



OS reference: Eye level: Direction of view: 641316 E 260542 N 14 m AOD 6°

Horizontal field of view:53.5° (planaPrincipal viewing distance:812.5 mm Paper size: Correct printed image size: 820 x 260 mm

53.5° (planar projection) 841 x 297 mm (half A1)

Camera: Lens: Camera height: Date and time:

Canon EOS 5D Mark II 50mm (Canon EF 50mm f/1.4) 1.5 m AGL 22/02/2020, 11:57:16

Contains Ordnance Survey digital data © Crown copyright, All rights reserved 2020 Licence number 0100031673

#### Figure: 29.14d Viewpoint 2: Friston, Church Road



OS reference: Eye level: Direction of view: 641316 E 260542 N 14 m AOD 6

Horizontal field of view:53.5° (planaPrincipal viewing distance:812.5 mm Paper size: Correct printed image size: 820 x 260 mm

53.5° (planar projection) 841 x 297 mm (half A1)

Camera: Lens: Camera height: Date and time:

Canon EOS 5D Mark II 50mm (Canon EF 50mm f/1.4) 1.5 m AGL 22/02/2020, 11:57:16

Contains Ordnance Survey digital data © Crown copyright, All rights reserved 2020 Licence number 0100031673

#### Figure: 29.14e Viewpoint 2: Friston, Church Road